

CHE General Assembly Reading, 05-07 February 2018

Towards an operational capacity to monitor fossil fuel CO₂ emissions

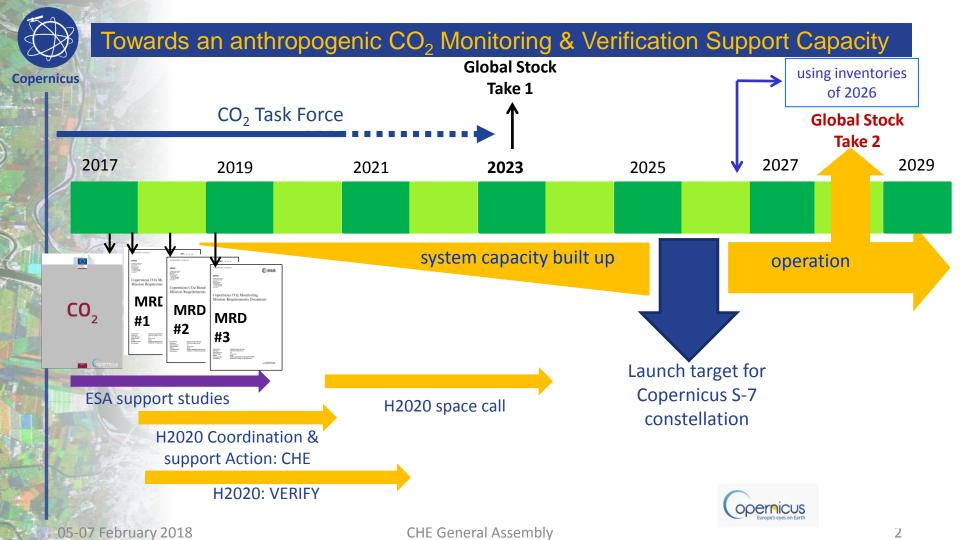
Bernard Pinty ⁽¹⁾ Greet Janssens-Maenhout ⁽²⁾, Mark Dowell ⁽²⁾ & H. Zunker ⁽¹⁾ with contributions from many experts ⁽³⁾

⁽¹⁾ EC DG-GROW, Copernicus unit I.2, Brussels, Belgium
 ⁽²⁾ EC JRC, Directorate for Sustainable resources, unit D.6, Ispra, Italy
 ⁽³⁾ Major international institutions



Space

f Copernicus EU
 Copernicus EU
 Copernicus EU
 www.copernicus.eu





- km & daily scales
- 1. Detection of emitting hot spots such as megacities or power plants.
- 2. Monitoring the hot spot emissions to assess emission reductions/increase of the activities.
- 3. Assessing emission changes against local reduction targets to monitor impacts of the NDCs.
- **4.** Assessing the national emissions and changes in 5-year time steps to estimate the global stock take.

200-400 ton/year

Accuracy

05-07 February 2018

2008/03/20 00:00 UTC Biogenic + anthropogenic XCO₂ [ppm]

Front of

fuel CO.

fossil

Front of

biospheric

(depleted)

CO.


COSMO model simulation on Cray XE6 «Monte Rosa» at Swiss Supercomputing Center CSCS

Simulation: Yu Liu & Nicolas Gruber (ETH) Animation: Dominik Brunner (Empa) & power Plumes from Anthropogenic CO₂: EDGAR v4.2 (JRC) Biospheric Co: VPRM (MPI Jena) power plants

> transport to Atlantic

CO₂ uptake by biosphere

CHE General Assembly



-4.8




Fossil CO₂ Emission Difference 2012-2007



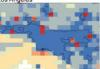
Budapes

Johannes











Chicago







05-07 February 2018

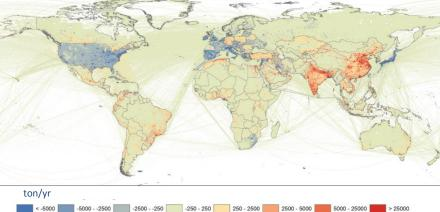




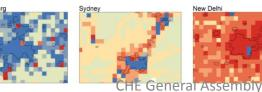


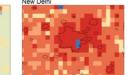


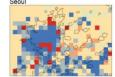




Change is expressed on a 0.1x0.1 degree grid




















5



CO₂ Monitoring Task Force Status

- Sub-task A (lead by EC-GROW & ESA):
 - Group of experts focusing on the space component
 - 5 meetings since June 2016
 - Output: Mission Requirements Document & Supporting Studies

Sub-task B (lead by EC-GROW & EC-JRC):

- Group of experts focusing on the end-to-end monitoring system
- Output: user requirements and preliminary high-level system architecture
- Output #1: Report on "Baseline requirements, model components and functional architecture for an operational Anthropogenic CO₂ Emission Monitoring & Verification Support Capacity"

Requirements (RQs) logic/sequence:

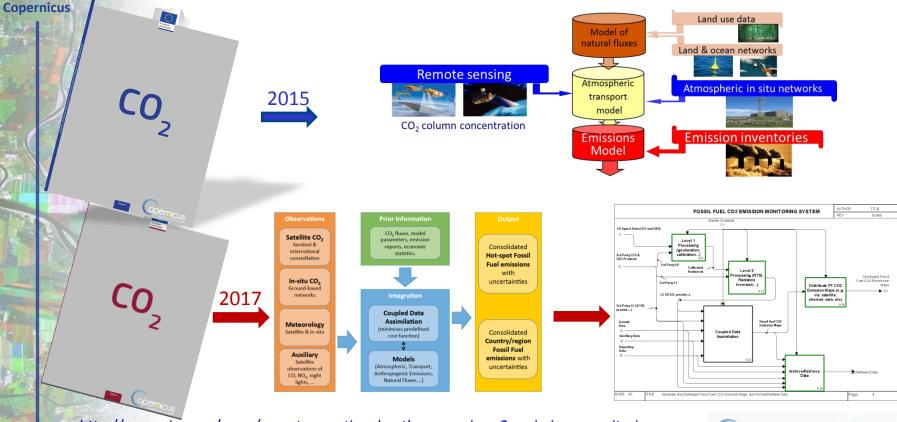
User RQs	\rightarrow product RQs	\leftrightarrow satellite product RQs
Policy	\rightarrow level 4	\leftrightarrow level 2

 $\begin{array}{ll} \leftarrow \rightarrow \text{ observation RQs} & \leftarrow \rightarrow \text{ instrument} \\ \leftarrow \rightarrow \text{ level 1} & \leftarrow \rightarrow \text{ level 0} \end{array}$





Functional Architecture – Basis for Future Implementation



http://copernicus.eu/news/report-operational-anthropogenic-co2-emissions-monitoring



http://edgar.jrc.ec.europa.eu 05-07 February 2018

CHE General Assembly



CO₂ Red Report from sub-task B

- Executive Summary
- Background and Rationale

Section 1: Emissions and Policy Requirements

- Input from National Inventory Agencies
- Scenario to assess the required CO₂ sensitivity
- Global versus regional versus local scales
- Needs and capabilities for a CO₂ MVS

Section 2: System Overview and Architecture

- > Architecture
- System functional elements
- Prior information
- > Data access, archiving and distribution
- Way Forward
- References
- list of abbreviations and definitions
- Annexes
- List of contributors







Way Forward for sub-Task Force B

- **Copernicus** > Reviewing inputs from system simulations to assess the system performance.
 - > Apportionment of requirements between system elements.
 - Identifying critical issues affecting the system design.
 - Engage stakeholders on the further adjustment of the requirements, including the functionality needed for decision-making basis for decision support system.
 - Outlining options for the physical realisation of the functional architecture, including conducting a survey of existing capabilities, need for developments, re-use.
 Make initial assessment of options of governance arrangement for a system.
 Implementation planning .
 - Provide a detailed assessment of activities and infrastructure requirements for in-situ observations (taking advantage of current EU investments and international partnerships)
 - Provide a overview of a strategy for calibration and validation of the system and it's implications on the observing component

05-07 February 2018

CHE General Assembly

3



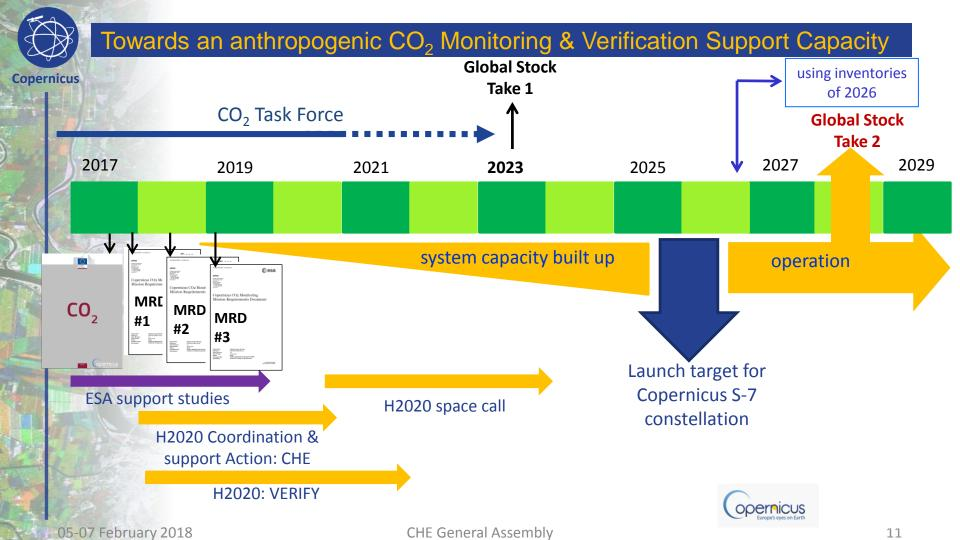
CHE main features of this coordination & support action

Main Objective: Preparation for a European capacity to monitor CO2 anthropogenic emissions

- Reconciling Top down and bottom up estimates
- Library of simulations for emissions and atmospheric transport
- Uncertainty trade-off for fossil fuel emissions
- Attributing CO₂ emissions from in-situ measurements

Expected Impact: The proposal is expected to lay the mature foundation for an independent spaceborne observation capacity for CO_2 in the context of Europe's Climate Change challenges. Coordination and networking efforts are expected to lay the foundation for the operational integration <u>of all relevant European capacities</u> as a subsequent step.

COPERCICUS European Commission





The Climate needs Space Toulouse, 10-11 October 2017

Thank you





 f
 Copernicus EU
 Copernicus EU

 Image: Copernicus EU
 www.copernicus.eu



Political Context and Challenges

UNFCCC Parties agreed for an "enhanced transparency framework" to be implemented bottom-up through national inventory reports (Paris Agreement, 2015) and complemented by a global CO2 Monitoring and verification support capacity to fill in gaps of data.

The global CO_2 budget needs to provide input to the 5-yearly global stocktake exercise established under the Paris Agreement.

➢ Analysis at local/regional level may help countries in evaluating the effectiveness of their CO₂ emission reduction strategies and possibly in defining revised Nationally Determined Contributions of the UNFCCC Parties.

Need to provide independent evidence on and verification of nationally reported anthropogenic CO2 emissions and help assessing the uncertainties and gaps associated with the emission inventories.



Copernicus Context: CO₂ Report –November 2015

'Towards a European Operational Observing System to Monitor Fossil CO₂ Emissions'

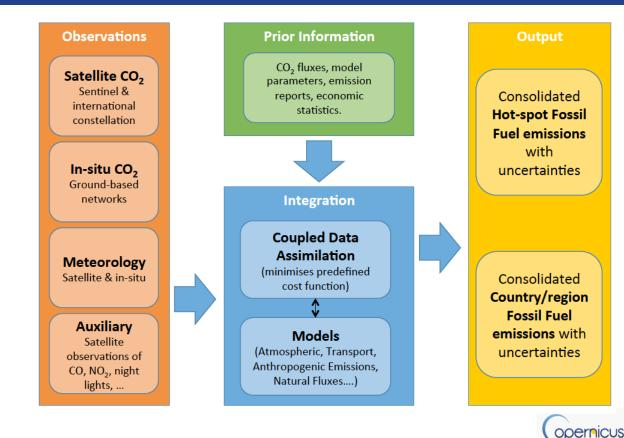
- Emphasis on systems: inventories, space-borne and in-situ observations, data assimilation framework, inversion system, transport models, decision support system
- Emphasis on operational intent from the outset
- Fundamentally underpinned by strong user requirements based on international commitments and corresponding EU Policy implementation
- Fundamental added value of international engagement on multiple aspects of system implementation/development



LU



Overview of the Core Elements of the Anthropogenic CO₂ Emission Monitoring & Verification Support (MVS) capacity



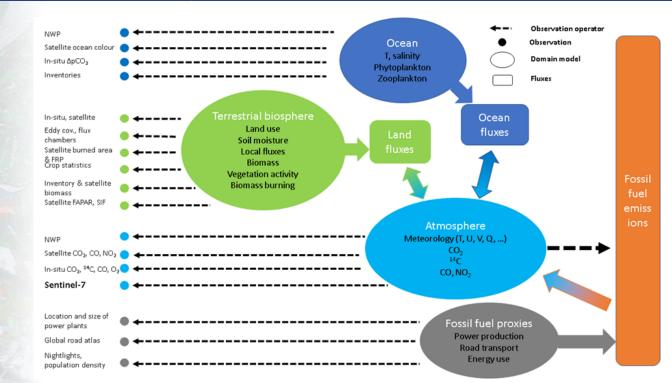
05-07 February 2018

CHE General Assembly



Copernicus

Models of the Sub-Systems



Overview of a fossil fuel emission inversion system with the model blocks as well as the potential observations that can be used to constrain the system 05-07 February 2018 CHE General Assembly

opernicus



Copernicus


Objectives and Requirements from the Space Component

Consolidation of baseline users and observations requirements (from sub-task B):

red report

Identification of mission objectives and mission requirements (from sub-task A):

- → Mission Requirements Document (MRD)
- Version 0 being finalised by Q3 2017
- Version 1 finalized by Q4 2017
- Need to address unconsolidated requirements







CO₂ Monitoring – Primary Observation Requirements (preliminary)

- Copernicus
- > XCO_2 precision: **0.5 0.7 ppm**
 - Systematic bias < 0.5 ppm</p>
 - Spatial resolution about 4 km²
- Continuously sampled swath width > 200 km
- Revisit around 3 days (poleward of 40 deg), over land & ocean

(by a constellation of N satellites)

Orbit equator crossing time 11:00 – 12:00 hrs

Band	Spectral range [nm]	Spectral resolution [nm]	SNR at reference radiance
NIR	747–773	0.1	400 - 600
SWIR-1	1590–1675	0.3	300 - 500
SWIR-2	1925–2095	0.55	200 - 400

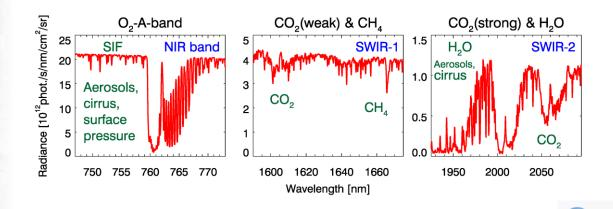
- * Radiometric uncertainty < 3%
- * Relative radiometric accuracy < 0.5%





Consolidating Requirements: Main Open Points

- Complementary NO₂ and/or CO observations for attribution of anthropogenic emission sources → Y/N?
- > Complementary **aerosol/cloud observations** for light path correction \rightarrow Y/N?
- ➤ Temporal/spatial coverage → how many satellites?
- ➢ Required precision → SNR and spectral sizing?





ESA-initiated Support Studies

Copernicus

Study	Sys.	Prod.	Obs.	Ins.	Start	End	Prime
Study on CCFFDAS	XX	Х			Q3 2017	Q1 2019	Inversion lab
Study on PMIF	Х	XX			Q2 2017	Q4 2018	LSCE
Study on NO ₂ -CO	Х	XX	XX		Q1 2017	Q2 2018	EMPA
Study on aerosol		XX	XX		Q2 2017	Q4 2018	SRON
Study on spectral sizing			XX	Х	Q3 2016	Q2 2018	SRON
Study on E2ES			Х	XX	Q4 2016	Q2 2018	IUP Bremen
Sys. & ins. pre-dev			Х	XX	Q1 2016	Q3 2017	Various
ACADIA – airborne sys.		Х	Х	XX	Q3 2017	TBD	ОНВ





Activity 1

- It includes activities such as the requirements apportionment throughout the systems as well as observation system simulations
- It will depend considerably on the timing and output from the (H2020) research programme projects
- We also need to establish the best mechanism interact/provide input • requirements from the TF to the projects
- Importantly, this also include item on DSS which is ill-defined in last report and which is required to complete the Architecture definition
- First output should be a cumulative roadmaps of Research projects deliverable (and TF/Programme needs) – up and including the definition of a sandbox version of the system





Activity 2

- It addresses the further development of the Architecture to identify it's physical realization (later iterative process with Activity 1)
- It should start with a current capability and infrastructure assessment across European institution
- It should address various options for governance of the system, involving all relevant European Institutions



Activity 3

- It includes two sub-elements:
 - detailed assessment of the need for the operational system of insitu observations and network, identify existing infrastructure and gaps, both with the EU and not.
 - to define a first order strategy for cal/val and quality control of the system (which should be mission independent) and highlight the main resources/infrastructure needs to implement this strategy
- It should also identify a first order budget requirement for the Insitu and cal/val elements

